#### THE CORPORATION OF THE TOWNSHIP OF WHITEWATER REGION

#### BY-LAW NO. 01-07-37

Being a By-law to provide for the naming and renaming of the highways, streets, roads and private roads within the Township of Whitewater Region.

WHEREAS Section 210 (111) of the Municipal Act R.S.O., 1990, Chapter M45, authorizes the Councils of local municipalities to pass by-laws giving names to or changing the names of highways, and for affixing the names at the corners thereof, on public or private property;

AND WHEREAS: Section 210 (111a) of the Municipal Act R.S.O., 1990 Chapter M45, provides that a by-law to change the name of a highway has no effect unless a copy of it, certified under the hand of the clerk and the seal of the Corporation, has been registered in the Land Registry Office;

AND WHEREAS Section 210 (111b) of the Municipal Act R.S.O., 1990 Chapter M45, provides that before a by-law is passed to change the name of a highway, notice of the proposed by-law shall be published at least once a week for four successive weeks in a newspaper having general circulation in the municipality, and the Council shall hear any person who claims to be adversely affected by the by-law and who applies to be heard;

**AND WHEREAS** the Council of the Corporation of the Township of Whitewater Region has caused a notice of the proposed by-law to be published, and at a meeting held on July 4, 2001 has heard any person who claims to be adversely affected by the by-law;

WHEREAS Section 210 (113) of the Municipal Act R.S.O., 1990, Chapter M45, authorizes the Councils of local municipalities to pass by-laws for keeping a record of highways;

NOW THEREFORE Council for the Corporation of the Township of Whitewater Region enacts as follows:

- 1. This by-law may be cited as "Amendment No. 2 to the Road Naming By-law" of the former Township of Ross (the Municipality).
- 2. The following new names for certain highways/streets/roads in the Municipality are hereby adopted and the affected roads shall hereafter be known by these new names:

New Name Garden Lake Trail Old Name **Spratt Lane** 

- By-law 21-97, the "New Road Naming By-law" of the Municipality, is hereby amended to incorporate the new road names described in paragraph 2 above, and the consolidation of this amendment is depicted by Schedules "A" and "B" attached hereto.
- 4. Schedules "A" and "B" attached hereto form part of this by-law.
- 5. THAT save as aforesaid all other provisions of By-law 21-97, as amended, shall remain in
- 6. This By-law shall come into full force and effect when a copy of it, certified under the hand of the Clerk and the seal of the Corporation, has been registered in the Land Registry Office.

READ a first and second time this 4th day of Tuly
READ a third time this 4th day of Tuly, 2001

Reeve

## SCHEDULE "A" to BY-LAW No. 0 (-07-37) Road Names in the Township of Whitewater Region

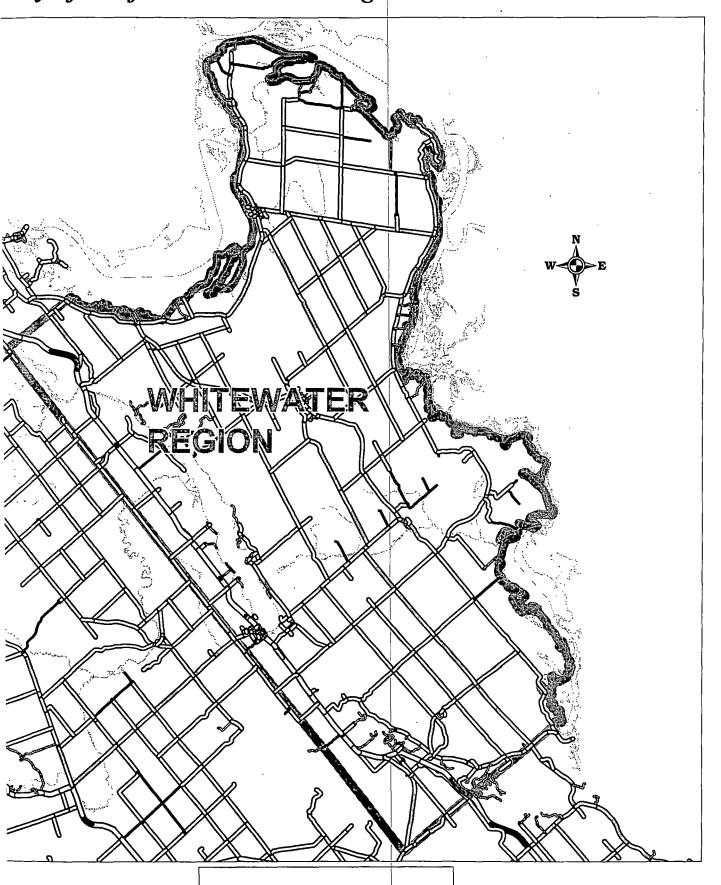
	•				
Acres	Road	Crawford	Street	Graham	Street
Alva	Drive	Creamery	Road	<b>Grants Settlement</b>	Road
Anderson	Drive	Creek	Street	Gratton	Trail
Anne	Street	Crosby	Trail	Greatview	Trail
Archibald	Street	Crystal	Trail	Greenway	Drive
Arthur	Street	Cul-de-Sac	Trail	Greenwood	Road
Ashbury	Trail	Curry	Lane	Grylls	Trail
Astrolabe	Road	Curtis	Trail	Gypsy	Lane
Bayview	Drive	Cuthbert	Trail	Haley	Road
Beach	Trail	Dale	Trail	Hannah	Street
Beachburg	Road	Dandelion	Drive	Harlow	Trail
Beattys	Trail	Daves	Trail	Harmony Bay	Lane
Behm	Line	Davidson	Road	Harriet	Street
Bennett	Road	Desjardins	Road	Harris	Crescent
Berts	Road	Dittburner	Road	Hawthorne	Road
Big Island	Trail	Dixon	Street	Heather	Place
Bird Lake	Trail	Dogwood	Trail	Helmer	Lane
Blackwell	Street	Dombroskie	Road	Hendry	Lane
Blind	Line	Dufferin	Street	Highcrest	Trail
Bonnechere	Street	Dunnes	Road	Highway 17	
Boxcar	Road	Dupuis	Line	Hila	Road
Branch	Trail	Eari	Street	Hilltop	Drive
Brazeau	Road	Edgewater	Trail	Hoff	Trail
Bromley	Street	Eldon	Road	Howard	Street
Bromley	Line	Elliott	Street	Hume	Street
Broome	Road	Elmac	Road	Hydro Bay	Road
Bulmer	Road	Emly	Trail	Indian	Road
Bunting	Trail	Emmaus	Road .	Industrial Park	Road
Butternut	Lane	Essie	Lane	Jamieson	Crescent
Byce	Road	Farnel	Trail	Jason	Street
Cads	Trail	Faught	Road	Jay Bee	Lane
Calvin	Road	Ferry	Road	Jeb Wood	Trail
Cameron	Street	Finchley	Road	Jessie	Street
Camp Galilee	Lane	Finnerty	Road	John	Street
Canal	Lane	Firehall	Lane	Juneberry	Lane
Canola	Road	Fletcher	Road .	Kenny	Trail
Carnegie	Trail	Foresters Falls	Road	Kerr	Line
Caroline	Street	Francoeur	Trail	Killdeer	Trail
Cedar Grove	Trail	Garden Lake	Trail	Kohlsmith	Road
Cedar Haven	Road	Garden of Eden	Road	Lachance	Trail
Cemetery	Road	Gervais	Road	Lacroix Bay	Road
Chaffeys	Trail	Gibson	Road	Lady Slipper	Lane
Chenaux	Road	Gilchrist	Way	Lapasse	Road
Cindy	Circle	Glen	Road	Lefty	Lane
Clem	Trail	Godfrey	Road	Lemaire	Trai!
Cobble Stone	Lane	Gore	Line	Lightning	Trail
Cornerview	Road	Gould	Street	Linde	Lane
	Trail	Government	Road	Little	Street
Coulonge Lake		Grace	Street	Lizards	Lane
Cowley	Street	Glace .	Jueer	F1761.772	Laile

Karajeraj.

						•
√Logan '	Lane	Perryhill	Road	Sutherland	Road	
Logos Land	Road	Pettigrew	Road	Synton	Street	
Lookout	Road	Phoebe	Street	Tammy	Trail	
Lovers	Lane	Pinewood Park	Road	Tanager `	Trail	
MacFarlane	Road	Pioneer Point	Trail	· Thibeau	Trail	
MacKercher	Drive	Pleasant Valley	Road	Thrasher Island	Trail	-
Magnesium	Road	Plug	Street	Timm	Road	
Main	Street	Poff	Road	Trevor	Trail	•
Malcolm	Street	Point	Trail	Truelove	Street	
Mallard	Lane	Powers	Road	Turcotte	Road	
Malloy	Road	Purple Finch	Trail	Two Mile	Trail	
Mansel Hill	Road	Put-In	Trail	Union Cemetery	Road	
Marie	Street	Queens	Line	Utronki	Road	÷
	Road		Road		Road	
Marjorie		Rafting	Street	Valleyview		
Martys	Trail	Raglan	•	VanKessel	Street	
McCoy	Road	Rapid	Road	Vera	Crescent	
McCoy Chute	Trail	Recreation	Street	Vizena	Trail	1
McDowell	Lane	Red Ash	Trail	Waite	Street	
McEwan	Trail	Red Pine	Road	Wallace	Drive	•
McGonegal	Road	Redwing	Trail	Watchorn	Drive	
McLaren	Trail	Rekowski	Road	Waterview	Road	
McLaughlin	Road	Riverdale	Street	Westmeath	Road	
McWitt	Trail	Roach	Way	Westross	Road	
Meadow	Street	Robert Colin	Lane	Whites Beach	Trail	
Meath Hill	Road	Robertson	Drive	Wild Duck	Lane	
Middle -	Street	Rollins	Road	Windy Island	Trail	
Mine View	Road	Ross	Street	Wood Duck	Trail	-
Minto	Street	Rossel	Trail	Wren	Drive	
Moores Beach	Road	Rox Siding	Road	Wright	Road	
Morglans	Trail	Saint Augustine	Street	Yakabuskie	Road	
Morris	Street	Saint Louis	Trail .	Yonder Hill	Trail	
Morrison	Drive	Sams	Road	Zion	Line	
Morton	Street	Sand Point	Road			
Mountain	Road	Sarah-Prissilla	Drive			
Mowat	Road	Saumure	Trail			
Moxam	Road	Scobie	Road		•	
Muskrat	Street	Service	Road			
Mussie	Trail	Shirley	Road			
Nancy	Trail	Simmons	Drive			
Nangor	Trail	Simpson	Street Trail			
Nicolai	Road	Sinkhole	Drive			
Oak Ridge	Trail ·	Skyline Smith	Street			
Oattes	Road	Snake River	Line			
Old Mill Bridge	Road		Trail			
Olmstead-Jeffrey Lake	Road	Spent	Drive			•
Orin	Road	Springfield Stalls	Lane			
Oriole	Trail	Stella Stewart	Street			
Orvilles	Trail		Road		•	
Owl	Lane	Stoppa	Road			
Pappin	Road	Sturgeon Mountain	Street			
Payne	Lane	Sullivan	Drive			
Pembroke	Street	Summerfield	DilAG	•		
		. ,			•	
						j.,
	•					
			1			latis between

WNSHIP OF WHITEWATER REGION unty of Renfrew Civic Addressing

**By-law No..** <u>01-07-37</u> **Schedule "B"** 



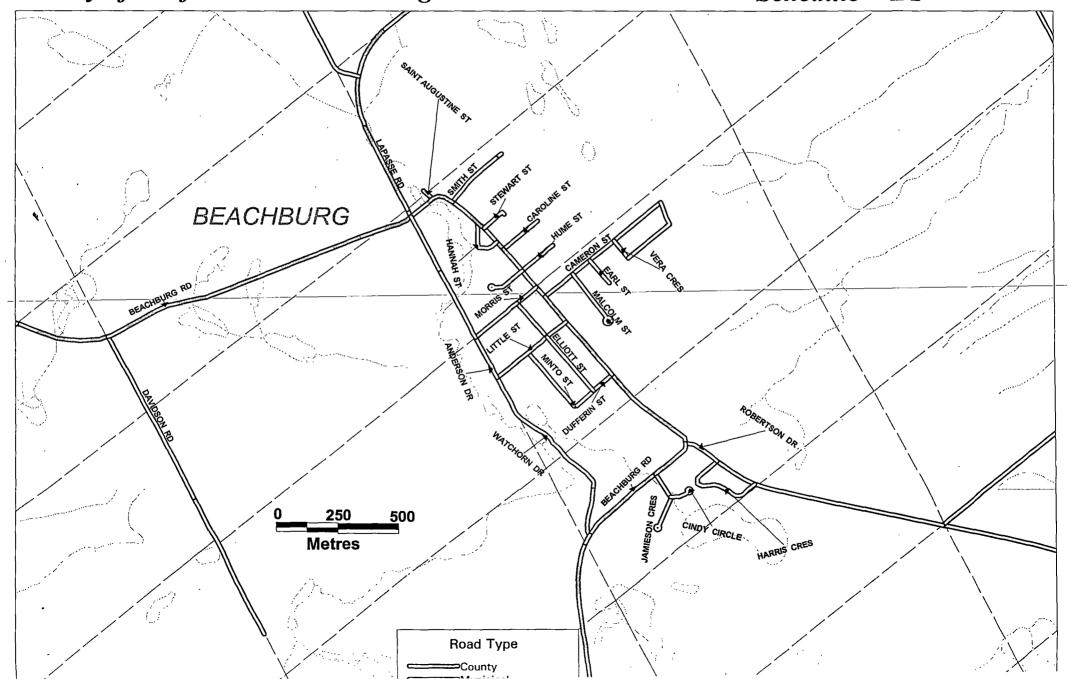
Road Types

County
Private
Provincial Highway
Municipal
Municipal Seasonal

resident.

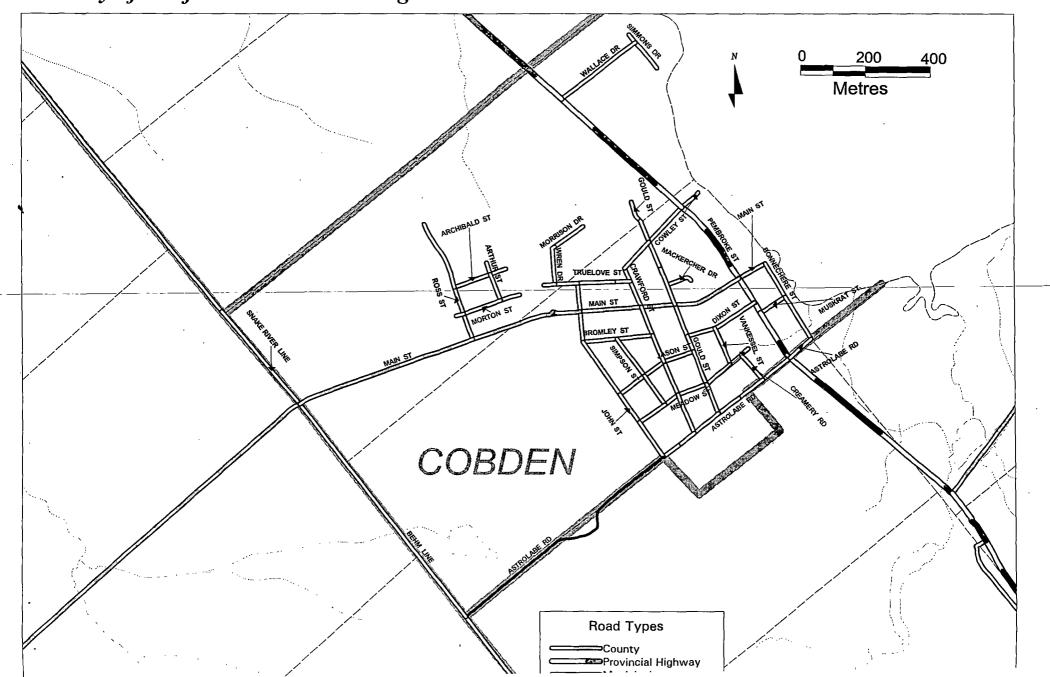
TOWNSHIP OF WHITEWATER REGION County of Renfrew Civic Addressing

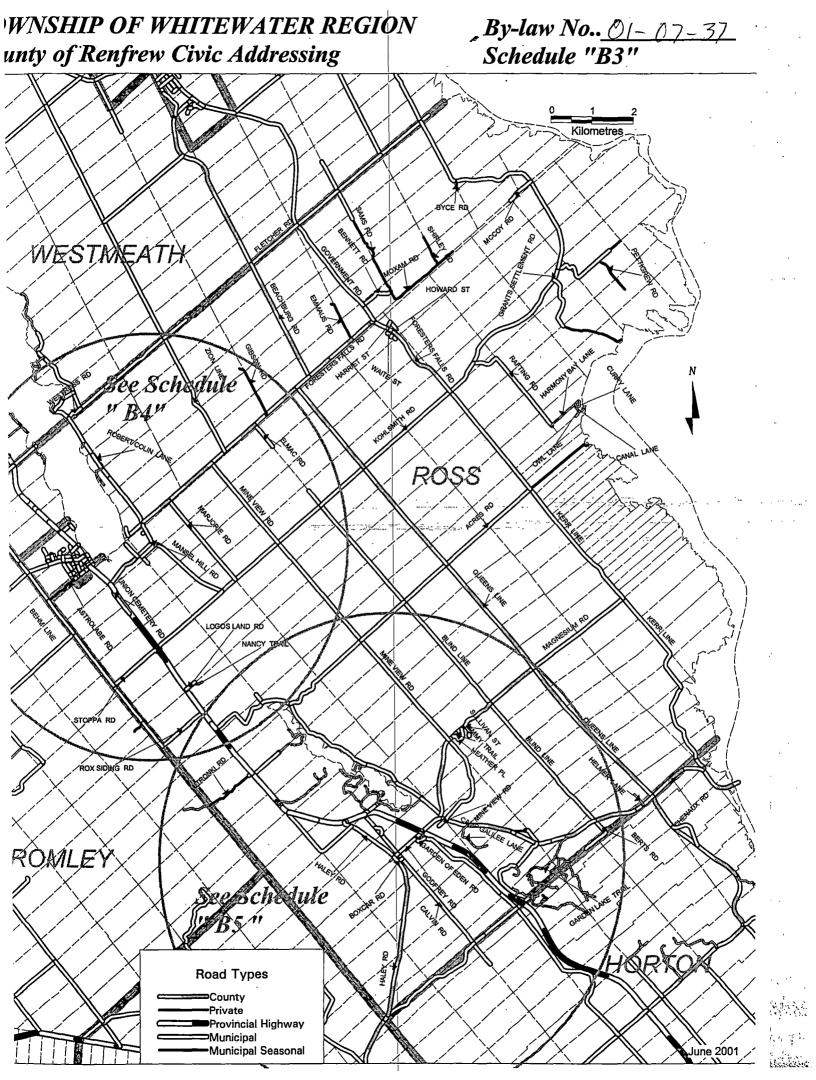
By-law No. 01-07-37 Schedule "B1"



#### TOWNSHIP OF WHITEWATER REGION County of Renfrew Civic Addressing

**By-law No.** 01-07-37 **Schedule "B2"** 



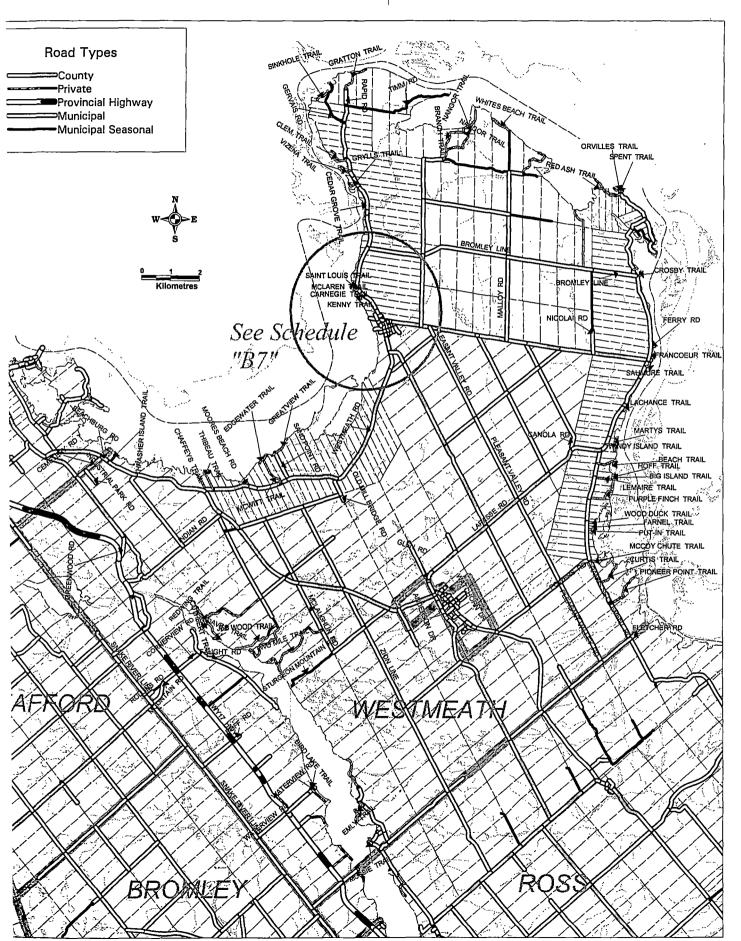


WNSHIP OF WHITEWATER REGION By-law No. 0/-07-37
unto of Renfrew Civic Addressing Schedule "B4" unty of Renfrew Civic Addressing VESTMEATH **@** ASHBURY TRAIL Road Types ⊃County Private Provincial Highway ⊃Municipal Municipal Seasonal June 2001

WNSHIP OF WHITEWATER REGION . By-law No. <u>() | - () 7 - 37</u> Schedule "B5" unty of Renfrew Civic Addressing Kilometres ŔOSS WILD BUCK LANE CHENAUX RD DANDELION DR Road Types County • Provincial Highway •Municipal Municipal Seasonal June 2001

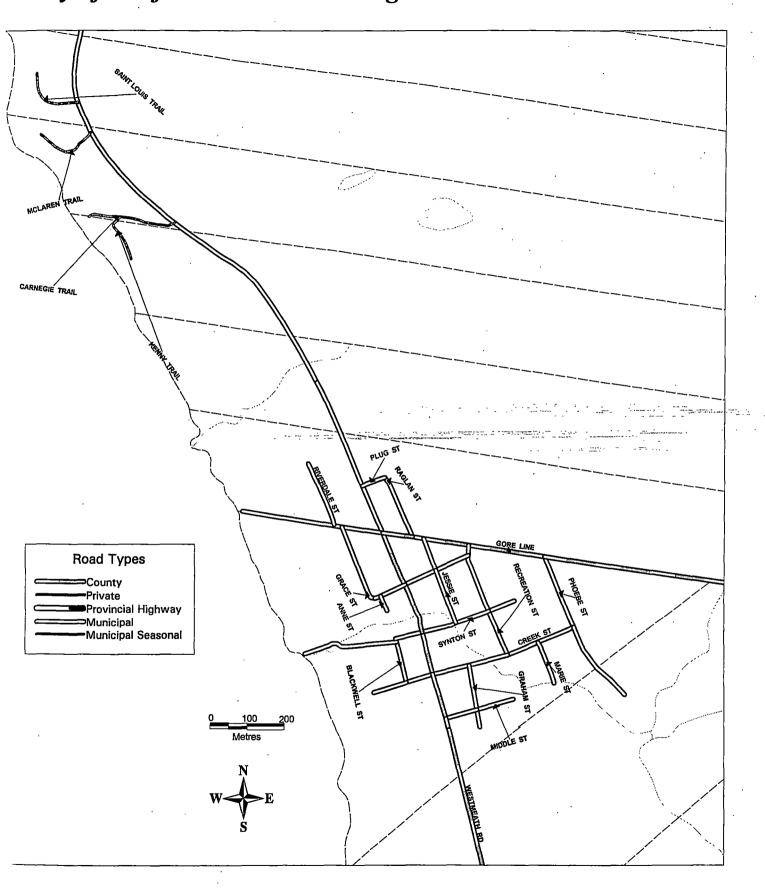
# OWNSHIP OF WHITEWATER REGION ounty of Renfrew Civic Addressing

**By-law No.** 01-07-37 **Schedule "B6"** 

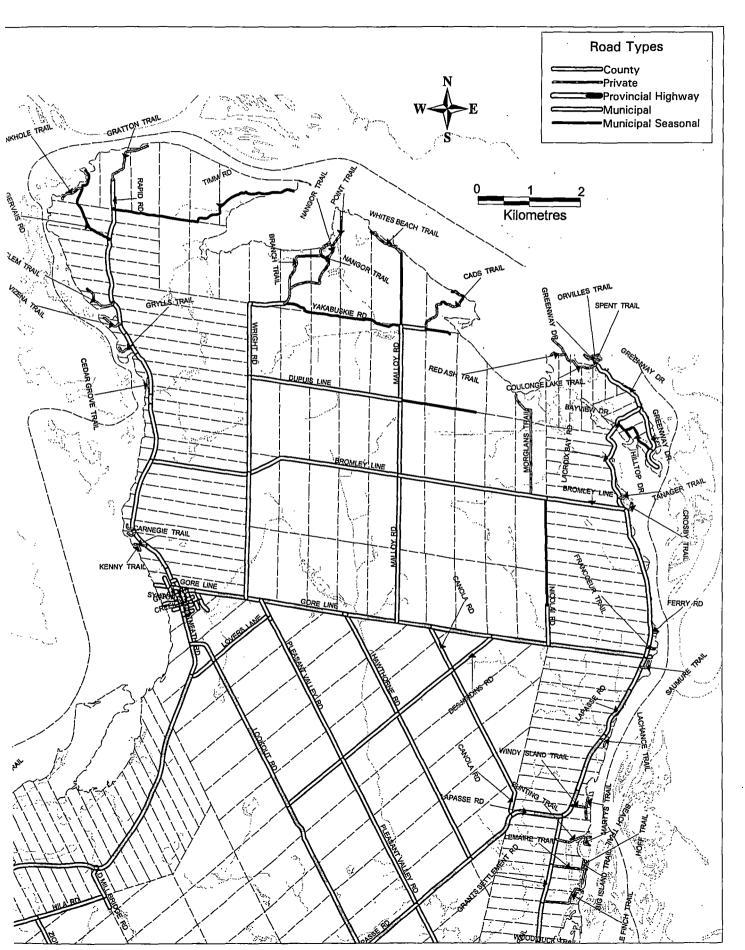


际"虚心"

## TOWNSHIP OF WHITEWATER REGION By-law No. 01-07-37 County of Renfrew Civic Addressing Schedule "B7" County of Renfrew Civic Addressing



### OWNSHIP OF WHITEWATER REGION By-law No. 01-07-37 ounty of Renfrew Civic Addressing Schedule "B8"



OWNSHIP OF WHITEWATER REGION, By-law No. 01-07-37 unty of Renfrew Civic Addressing Schedule "B9" PASSE RD. WESTMEATH Kilometr Road Types County Private Provincial Highway Municipal Municipal Seasonal

WNSHIP OF WHITEWATER REGION, **By-law No.** 01-07-37 **Schedule "B10"** unty of Renfrew Civic Addressing WESTMEAT Road Types County Private Provincial Highway Municipal Municipal Seasonal Kilometres BROMLEY